

# **Ardmore Park Quarry**

CCC Meeting 2:30 pm Friday 15<sup>th</sup> September 2023

## Introduction

- Summary of operations
- Management Plans and Annual Review
- NRAR Notice
- Noise monitoring
- Environmental monitoring
- Discharge trial
- Road (haul route)
- Parsonage
- Larbert Tree
- Complaints and feedback



## Operations

- Average approx. 40 truck loads per day.
- YTD sales FY 22-23 approx. 90% compared to last year.
- Proportion of rock sales increasing – will continue as new rock customers come on board.
- Back-filling of the void continues.
  - Filled areas currently used for stockpile storage
  - Once area is sufficient, rehabilitation can commence (expected within 18 months, market dependent)



#### **Management Plans**

• No update: still awaiting response from DPE.

#### **Annual Review**

• The 2022 Annual Review was approved by DPE on 2 May 2023 and is available on the Multiquip website.

#### **NRAR Notice**

- NRAR Direction complied with, communication sent on 7 March 2023.
- No further action.

#### Noise Monitoring

- Undertaken by Pulse White Noise Acoustics in August 2023.
- Assessment of quarry operational noise upon four residences at five locations.
- Assessment of traffic noise upon four residences at four locations.
- No non-compliances identified.
- Results have been made available on the website as normal.



## Monitoring



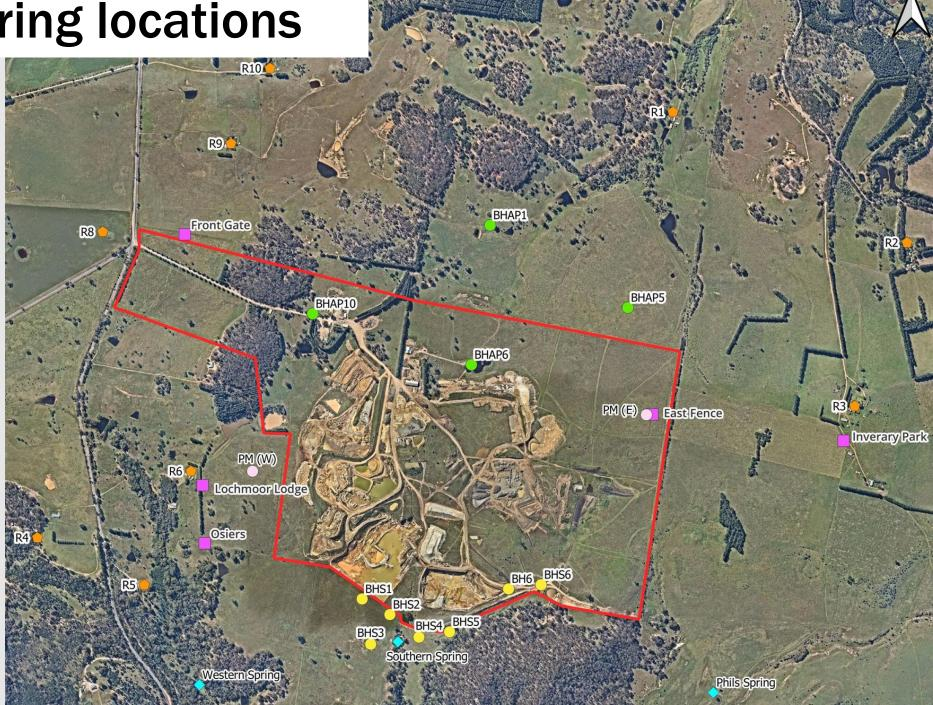
- Continues to be undertaken monthly in accordance with EPL
- All monitoring results are now uploaded monthly in a combined Environmental Monitoring Report (rather than formerly split between EPL and Project Approval). Up-todate for August.
- Water sampling most recently conducted in July.
- Additional water sampling associated with the discharge trial undertaken as required.

#### Site monitoring results

- Groundwater standing water levels
  (SWL) have generally remained stable
- Some recent SWL decreases identified in sand bores close to Old Pit – potentially related to discharge, longterm data to be reviewed.
- Elevated dust readings from January and March could not be directly attributed to quarry or discounted, notified to DPE.
- Particulate matter results well below relevant limits.

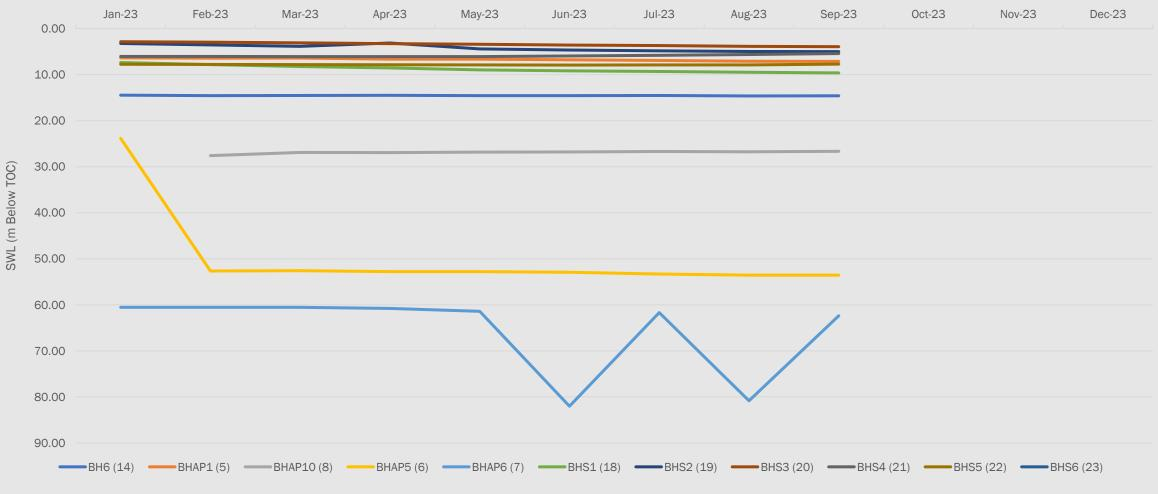


#### **Monitoring locations**



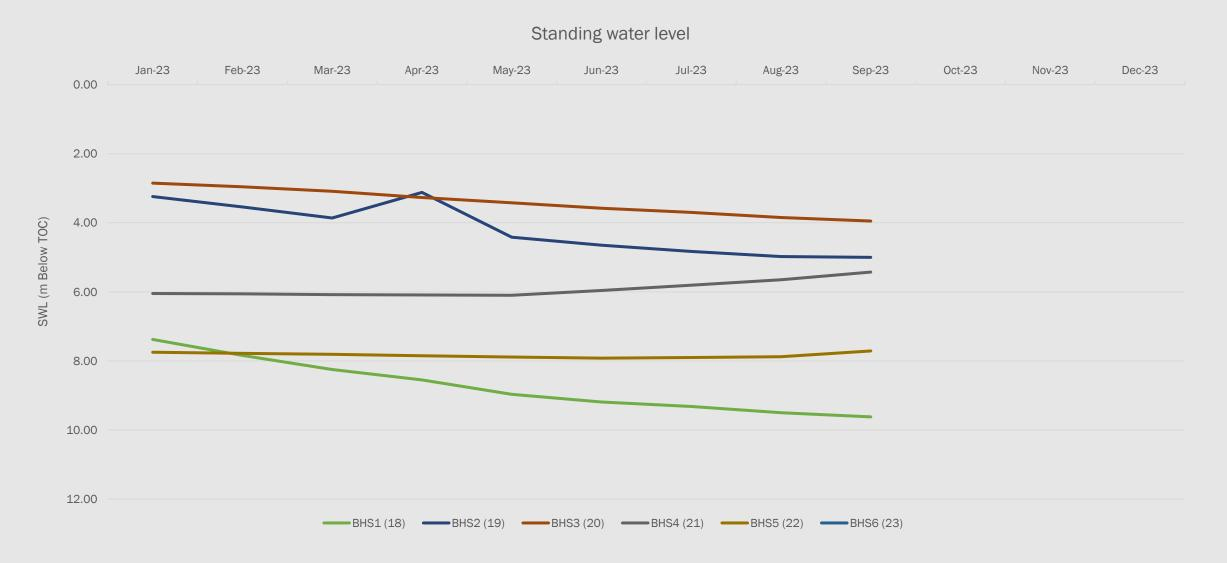
#### **Monitoring bores - standing water level (depth)**

Standing water level



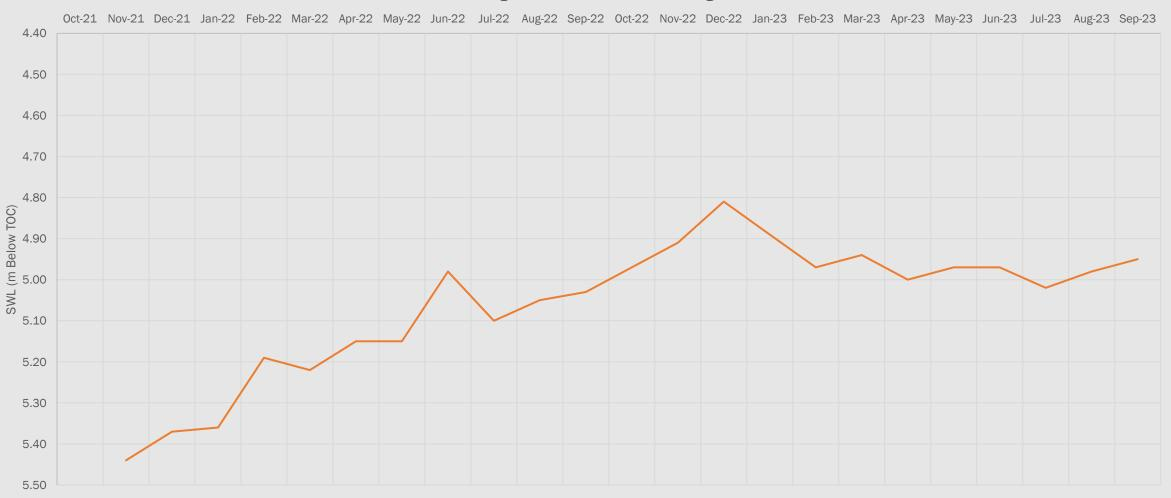
- Missing data for BHAP10 due to false reading recorded in January
- Lowering of BHAP5 SWL due to relining of bore in January
- Low BHAP6 readings impacted by use of pump during measurement

#### Sand monitoring bores - standing water level



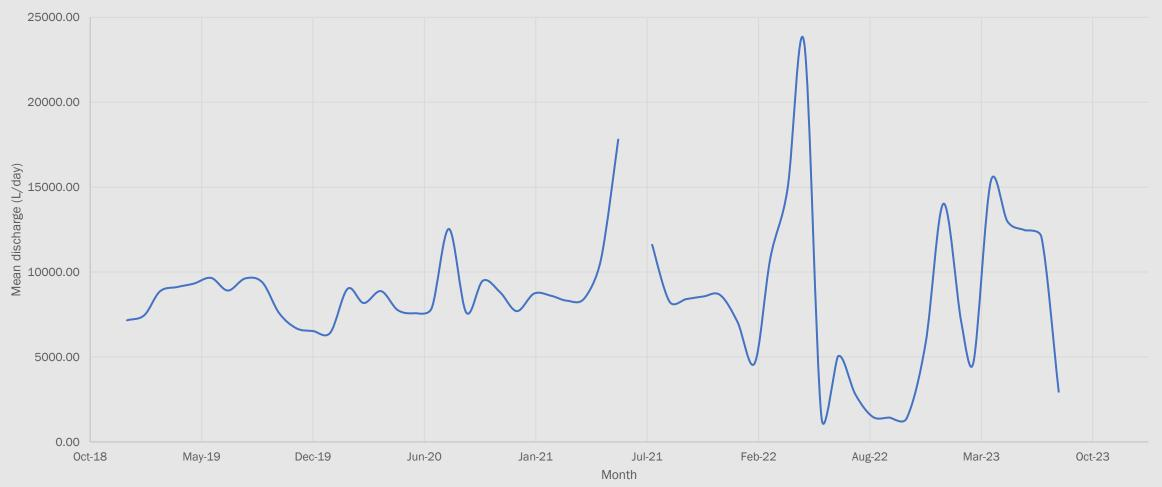
#### **Standing Water Level - Damar Lodge**

Standing Water Level - Damar Lodge



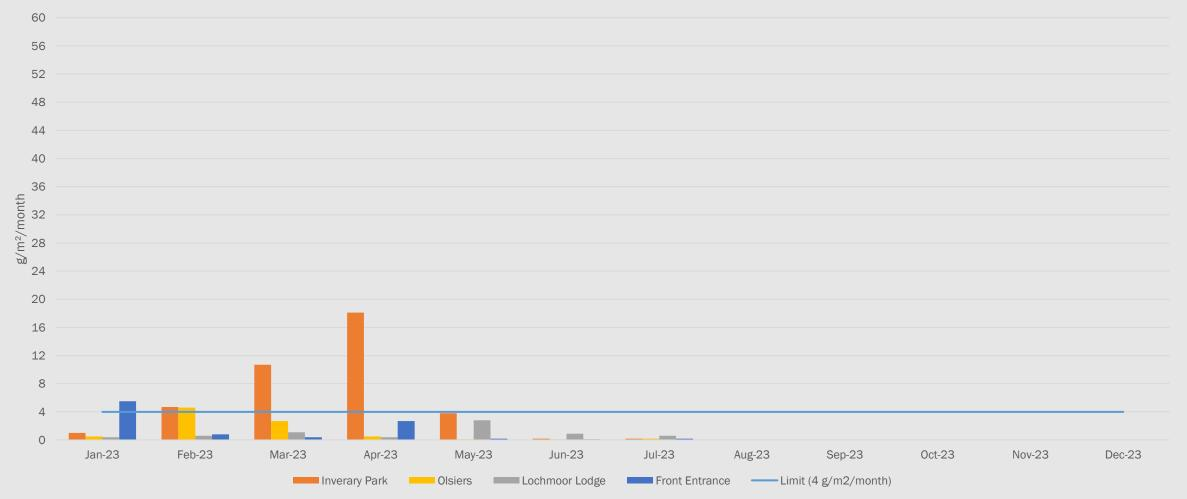
### **Spring Flow - Inverary Park**

Phils Spring 2019 - Present



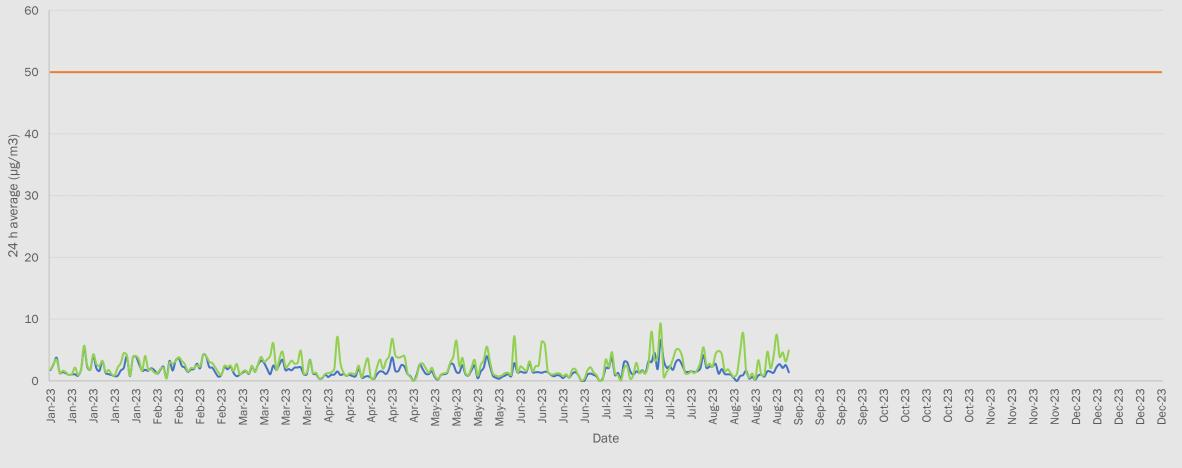
#### **Deposited dust (insoluble solids)**

Insoluble Solids - 2023



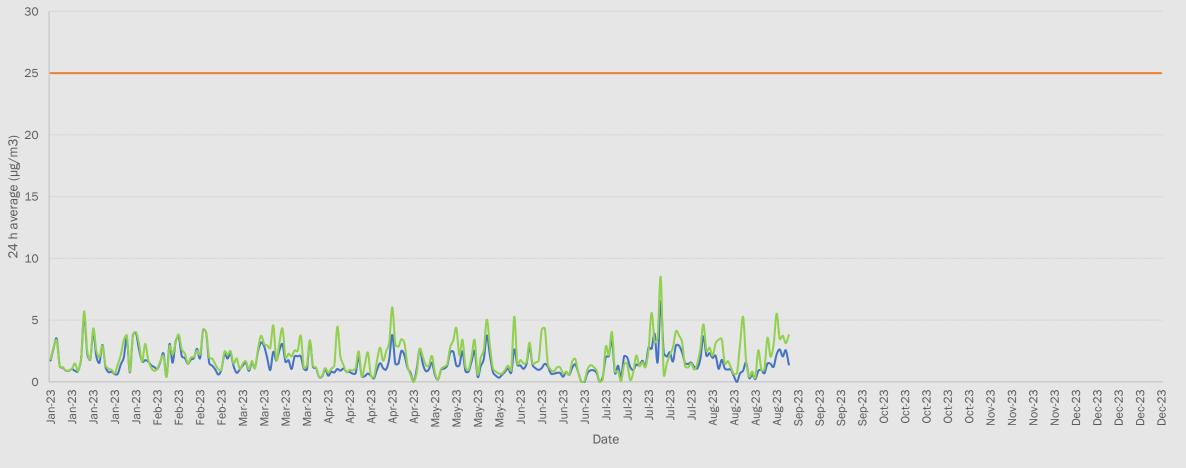
#### Particulate matter - PM10 (IR Sensor)

PM10



#### Particulate matter - PM2.5 (IR Sensor)

PM2.5



## **Discharge trial**



- EPL varied to allow a discharge trial, completed in August 2023
- Water accumulated in Old Pit successfully discharged
- Thorough assessment:
  - Characterisation of water quality prior to discharge
  - Daily validation analysis of water during discharge
  - Photo point monitoring for physical impacts
  - Ambient water quality monitoring for chemical impacts
  - Regular reporting to EPA
- No negative impacts observed during the trial
- Will apply for permanent discharge from EPA

#### Parsonage


- Grates installed for protection but to allow ventilation (Oct '22)
- Surroundings regularly mowed





#### Road (haul route)

- Council road works completed, except for black spot works.
  - Jerrara Road back to an 80 zone.
- No further works proposed.



#### **Larbert Tree**

• New sign installed

#### "THE LARBERT TREE"

This gum tree is known as "The Larbert Tree". From the late 1880s a finger sign attached to the tree directed travellers on the Great South Road to Larbert where they crossed the Shoalhaven River on the way to the Braidwood Goldfields. Mail for residents along Tarago Road, now called Lumley Road, was left for collection in a hollow in this tree.

Contact Goulburn Mulwaree Council prior to undertaking activities that may affect this tree.



## **Complaints and feedback**

- Once complaint received since the March 2023 meeting.
  - 23 March 2023: Noise levels at residence

